


# Kings Community Nature Space Engagement No. 1

November 15, 2022 6:30 – 8:30pm



# Agenda

6:30

8:30

- Opening Comments
- Background and Brief Q&A
- Short Break
- Design Charette
- Sharing and Visioning
- Closing

# Background

1950's

BC Hydro purchased former farmland

2018

- BC Hydro announced intention to sell the land
  - The community campaigned for the property to be protected and began fundraising

2019

- The District of Saanich acquired the property
- Fundraising, private donations, and local government contributions supported the purchase



# Background

WE ARE HERE! 2022

Saanich Council directed staff to proceed with public consultation

## **Current Phase**

Explore VISION for the space

This will guide what could happen here in the future

Survey No. 1

Collect feedback on key questions about the future of the green space

Engagement Event No. 2

Identify the DRAFT VISION statement and the DRAFT GOALS

Discuss various management models and collect community input for Council's consideration

Survey No. 2

Collect feedback related to materials presented in Engagement Event No. 2

Engagement Summary

We will use input to guide recommendations presented to Council

### **Next Phases**

Year 2

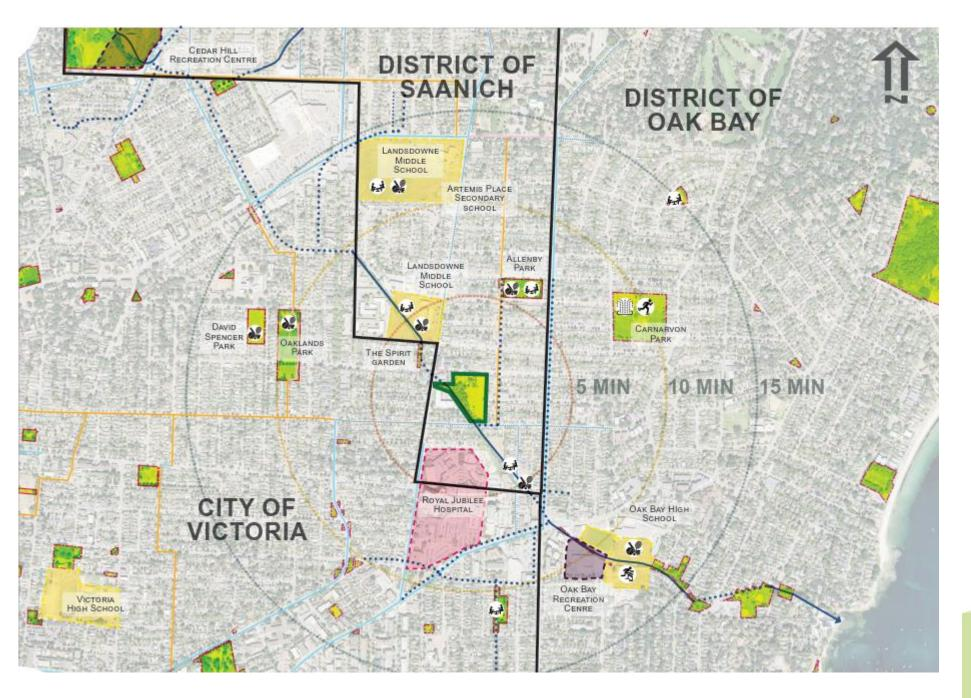
Draft Concept Plan will be developed to reflect the vision and goals for the space

Year 3

Final Concept Plan presented to Council

Year 4 & Onwards

Concept Plan implementation begins



## Municipal Context

#### LEGEND

Kings Community Nature Space

Municipal Boundary

Bicycle Lane

..... Bicycle Route

Off-road Cycleway

Shared Cycleway

 Bowker Creek Channels & Tributaries

Bower Creek Culverted
 Channels & Tributaries

Parks & Open Space

School Sports Fields

Recreation Centres

---

Athletic Park

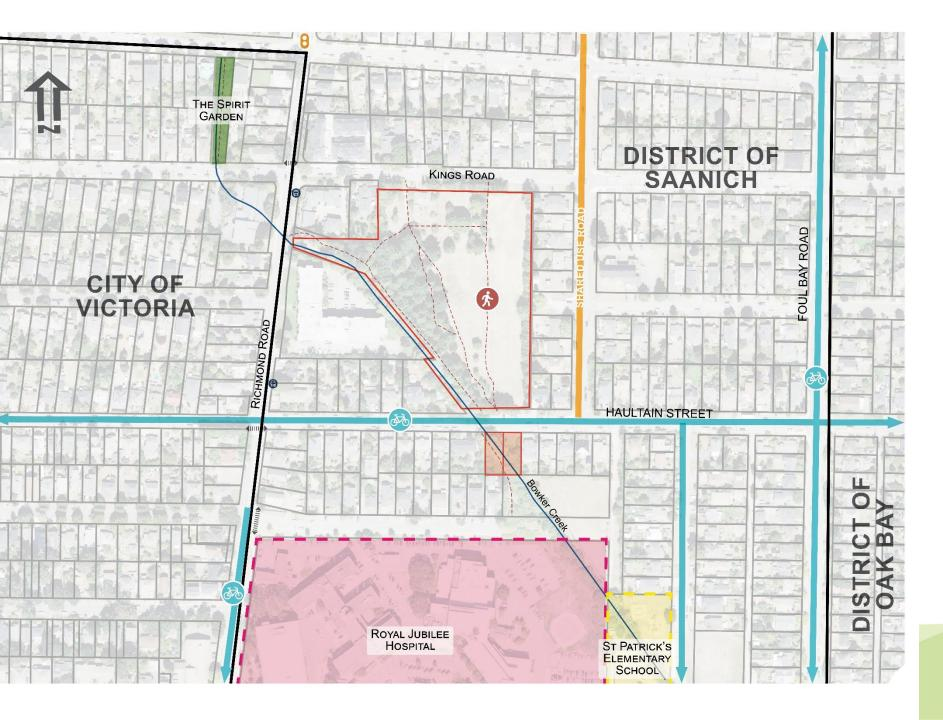
→ Playground

Pi-L

Splash Pad

\_

Sports field/Court



# Local Area Context

#### LEGEND

Kings Road Community Nature Green Space Boundary

Municipal Boundary

Bicycle Route

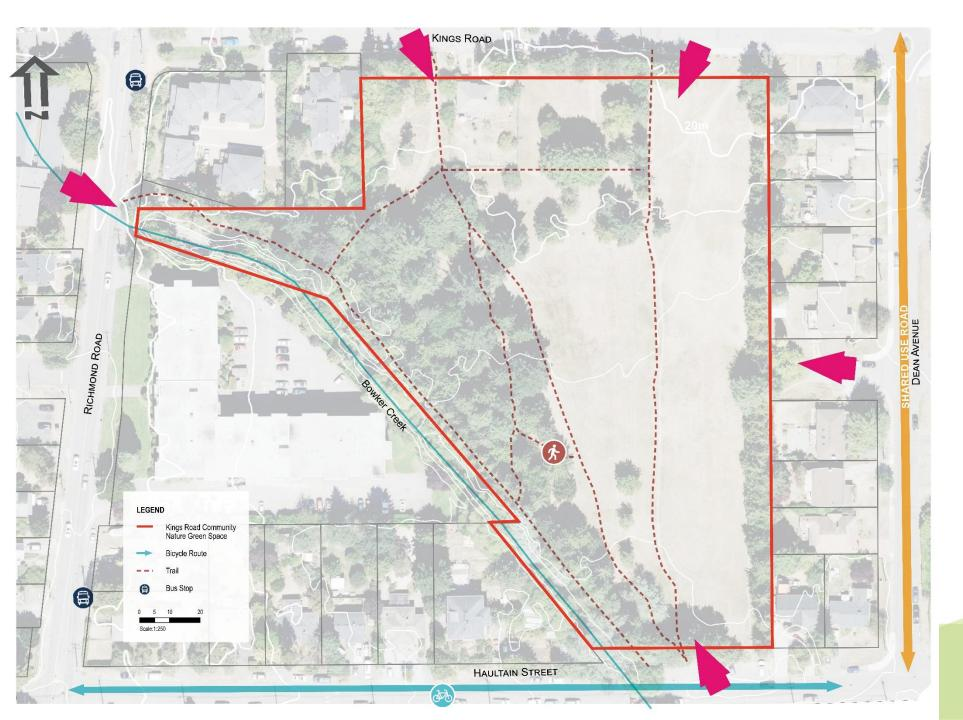
---- Trail

Bus Stop

4111▶ Crosswalk

Solar Crosswalk Beacon

District Owned Lot



# Kings Community Nature Space




# Kings Community Nature Space

- 2.23 ha (5.5 acres)
- Bowker creek
- Formal planting on conifers near creek

#### **Advantages**

- Open space that is flat
- Unique mature size trees
- Central and well-connected



## Parkland Protection

The property will be zoned P-4 (Recreation & Open Space) with residential-zone around the current dwelling

The rezoning to P-4 will proceed to public hearing, then added to Park Reserve Bylaw, if passed.



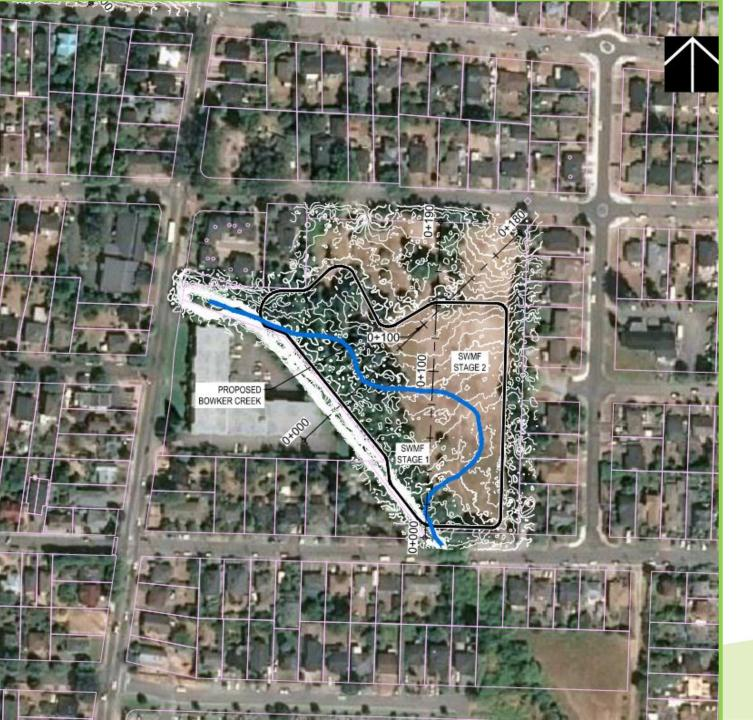
## What *could* happen here?

#### Examples of permitted uses:

- Informal recreation
- Playground
- Plaza space
- Multi-modal pathways
- Habitat restoration
- Dog features
- Community gardens

#### Examples of non-permitted uses:

- Housing
- Recreation Centre
- Pickleball



# Bowker Creek Blueprint

 Creek realignment feasibility considerations

## Resource Considerations

Realizing the VISION of this space could require significant investment.


Common Shared Space Features / Treatments	Complexity	Cost Variation
Community Gardens	**	\$
Plaza with Parking		\$\$
Playground		\$ - \$\$\$
Ecological Restoration		\$\$\$
Nature Centre		\$\$\$\$
Creek Realignments	****	\$\$\$\$\$





## **BREAK**

Please return by **7:15pm** 





## What is a charette?

- Scale
- Context
- Use



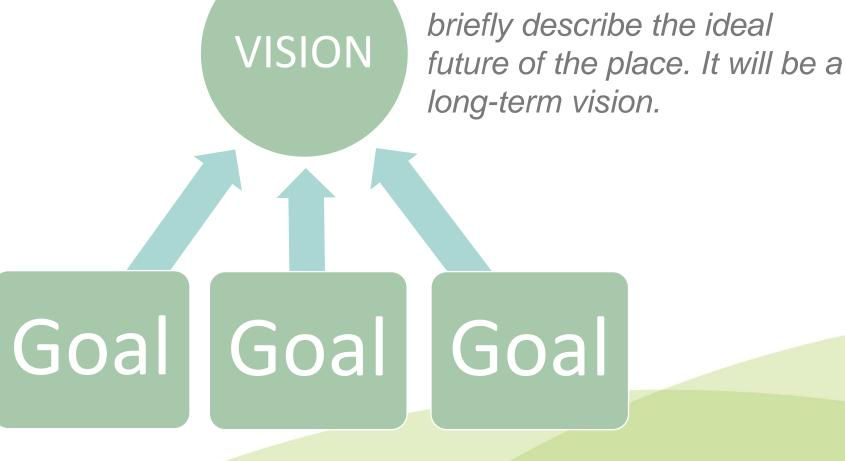
## To think about...

- What is great about Kings Road Nature Green Space?
- What is not great?
- What characteristics of the space should be protected?

## DREAM BIG! BE BOLD.

- Imagine this space in 15 years. What does it include? What does it look like and feel like?
- What community needs could this space fulfill?
- What features should be included?

# When goals are achieved the Vision will be realized.



The Vision statement should



# Example Vision, Cedar Hill Park

Cedar Hill Park balances nature, community, and recreation in a harmonious way. People, place and the environment share an intimate connection that fosters mutual health and well-being. We are all stewards of the park, committed to its long-term preservation and enhancement.

# **Example Goals**

#### Goals are needed to support the long-term vision.

- Goal: Move the Bowker Creek Blueprint forward
- Goal: Provide a clear plan for the protection and enhancement for the natural areas in the park
- Goal: Redesign the multi-use trail so that it is safe and reduces user conflict
- Goal: Provide opportunities in the park for those with limited mobility
- Goal: Provide additional picnic and seating opportunities in the park
- Goal: Develop a 'Model 1' playground for children ages 2 to 12



# Closing and Next Steps

- All information will be summarized and shared on the project page at Saanich.ca/kingspark
- Engagement No. 2, December 6, 2022 (Virtual, register by December 2)
- Survey details to be shared in the coming days!



## Thank you



Contact us at <a href="mailto:parks@saanich.ca">parks@saanich.ca</a> or 250-475-5522 with any other feedback or questions.



saanich.ca/kings