


Strategic Update Strategic Update

DRAFT PLAN COMPONENTS

SCAN Workshop

May 31, 2023





Workshop Agenda

- 1. Welcome & Housekeeping
- 2. Draft Plan Overview
- 3. Strategic Land Use Directions
 - #2 Priority Growth Areas
 - #3 Housing Diversity in Neighbourhoods
- 4. Relationship between OCP and Area-based Plans5. Next Steps



Project Background

Strategic OCP Update

Saanich




Why a "Strategic" Update

- Majority of plan content still relevant
- Build on recent processes and adopted policy/Council direction
- Effective use of limited resources
- Make priority updates in a short time frame



Project Scope – Administrative

- Update OCP to incorporate recent Council work
 and District-wide processes
- Integrate new demographic data/relevant statistics
- Refine sustainability framework
- Strengthen monitoring/implementation



Project Scope – New Areas

- Add "Corridor" policies and designation
- Expand on "missing middle" housing/infill policies
- Update guidance on parks for complete communities
- Further enhance walkable neighbourhoods
- Provide more clarity on maps



Project Phases





Complementary Initiatives

- Centre, Corridor and Village Plans
- Community Amenity Contribution and Inclusionary Housing Program
- Update of Design Guidelines
- Neighbourhood Homes Study
- Resilient Saanich / Biodiversity Conservation Strategy and Urban Forest Strategy
- Active Transportation Plan
- Economic Development Strategy





Draft Plan Overview

Strategic OCP Update



Document Redesign



Reframing from 3pillar structure to functional areas

More graphics to explain concepts and section objectives to guide policy

18

Plan Vision



- No Change in Vision
- Values are also not changing but are no longer explicitly included in the document > incorporated into Section Objectives and framing



Sustainability Foundations

Three Pillars



Complementary frameworks guiding our policy direction

One Planet Living

Health and happiness
 Equity and local economy
 Culture and community
 Land and nature
 Sustainable water
 Local and sustainable food
 Travel and transport
 Materials and products
 Zero waste
 Zero carbon energy

15-Minute Community





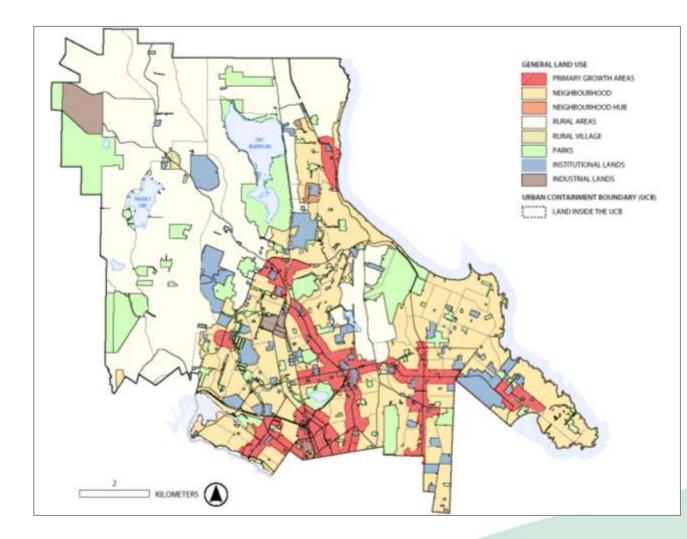
Climate 100% Rene & Resilient S

Climate Change Response

- Incorporated as a Plan foundation
- Recognizes to achieve targets and implement adaptation strategies the response needs to take an overarching District-wide approach
- Applicable policies also woven through the different sections

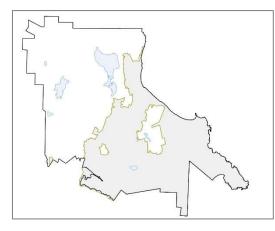


Restructured Land Use Section



- 2008 > Centres + Villages
- Move to Primary Growth Areas
 - Corridors to connect areas
 - Integrate with transit
 - Clarify boundaries at the parcel-level
- Strengthen policy to increase options in Neighbourhoods
- Added "Hubs" to support 15minute community concept

Four Strategic Land Use Directions



Maintain the Urban Containment Boundary



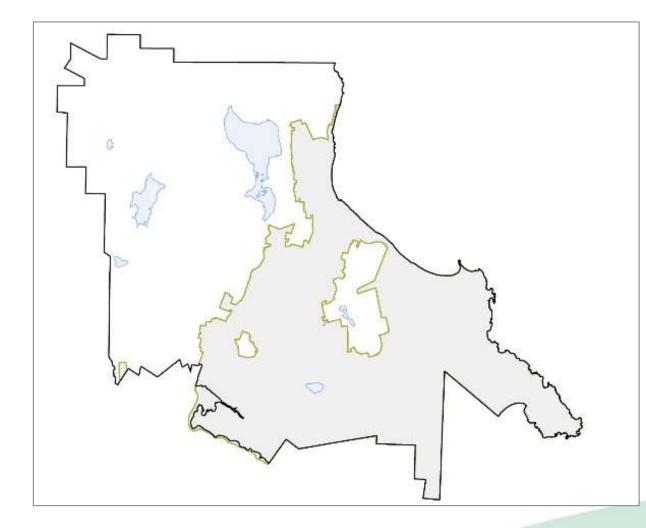
Expand Housing Diversity in Neighbourhoods Accommodate most New Development in Primary Growth Areas



Make Saanich a 15-minute Community



1. Maintain the Urban Containment Boundary



- Retain agricultural land and natural areas
- Reduce urban sprawl
- Support low/no carbon transportation modes
- Encourage efficient use of infrastructure and public investment.

4. Make Saanich a 15-Minute Community



- Evolving "Complete Communities"
- Build on the existing network of Centres and Villages to make Saanich a walkable 15-minute community
- Goal that all households within the UCB are within a 15-minute (or 1.2km) walk of key amenities to support daily living
- Long-term planning will guide land use changes where gaps exist to better meet community needs
- Aspirational approach



Housing Section

- Major re-write
- All components in one place
- Strong language re: housing gap
- Five focus areas
 - Overall housing supply to meet housing needs
 - Rental housing supply
 - Affordable and supportive housing supply
 - Expand the diversity of housing choice
 - Strengthen partnerships to improve housing strategies and outcome





First Nations

- Territorial acknowledgement
- Revised history section
- First Nations reconciliation
- Indigenous Relations section
- Policies woven throughout document
- Consultation planned for Spring





Implementation and Evaluation

- Identified several priority actions
- 5-year evaluation cycle, observe trends/progress
 - Status of the implementation of priority actions
 - Progress of Strategic Land Use Directions
 - Update demographic, housing, and census data
 - Alignment with other policy documents and initiatives
 - Indicator framework (20-25 key indicators)
- More frequent housekeeping amendments
- Relationship of OCP to LAPs / CCV plans

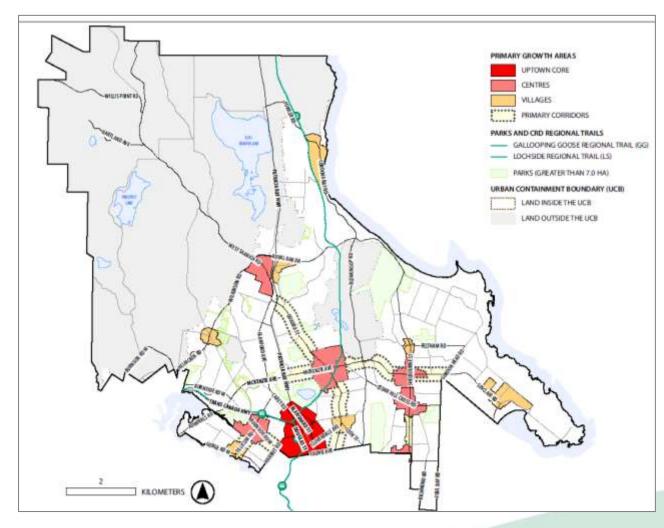


Priority Growth Areas

Discussion Topic # 1

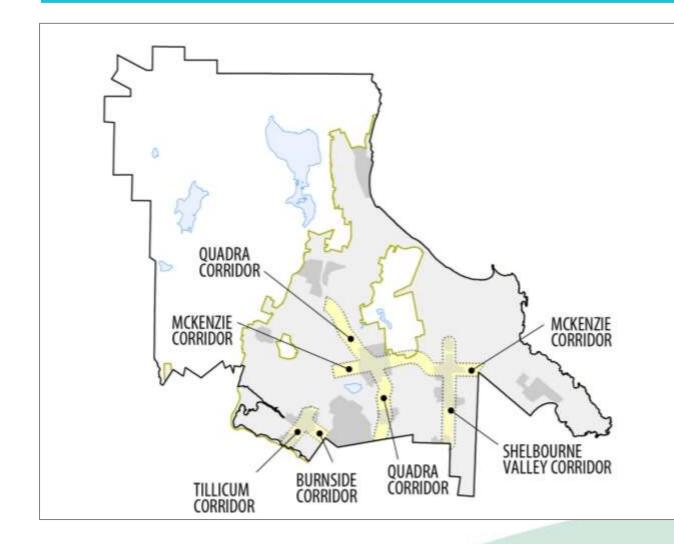


2. Accommodate most New Development in Primary Growth Areas



- Plan for majority of new growth
- Create vibrant Centres and Villages supported by transit Corridors
- Recognize primacy of Uptown
- Expand the range of services, amenities, active transportation connections, higher density housing and employment opportunities.

2. Primary Growth Areas - Overview of Corridors

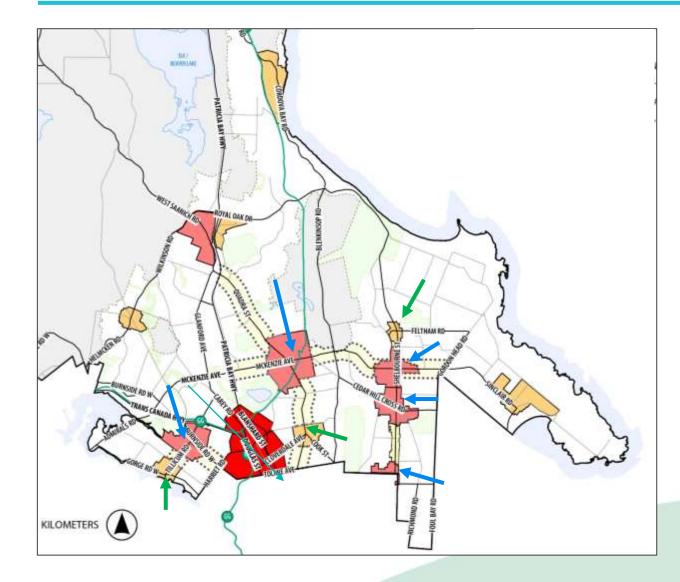


- Residential oriented, supported by limited mixed use
- Linked with sustainable transportation forms
- Primary Corridors mapped conceptually in OCP
- Secondary Corridors to be identified in area planning
- Higher heights considered where Primary Corridors overlap with Centres and Villages

Draft Building Heights

Land Use	Max. Bldg. Height	Existing or New Policy
Uptown Core Centre	Per UDP	No Change
Centres	Up to 8 Storeys	No Change
Villages	Up to 4 Storeys	No Change
Primary Corridors	Up to 6 Storeys	New Policy
Primary Corridors + Centres	Up to 12 Storeys	New Policy
Primary Corridors + Villages	Up to 6 Storeys	New Policy
Neighbourhoods	Up to 4 Storeys	No Change

Primary Corridor Overlap Areas



- Centres →
 - Quadra McKenzie
 - Tillicum
 - Shelbourne
 - Hillside
 - University
- Villages →
 - Four Corners
 - Gorge
 - Feltham

Parcel Boundaries | Centres and Villages

- Mix of mapping approach depending on level of planning
- Recently detailed planned areas > hard boundaries
 - Uptown Core Centre
 - Cordova Bay Village
 - Cadboro Bay Village
 - Shelbourne Valley (Feltham Village, University Centre, Shelbourne Centre, Feltham Village, Shelbourne Corridor)
- Quadra McKenzie Study draft conceptual boundaries
 - Quadra McKenzie Centre (University Centre is under review)
 - Four Corners Village



Areas with Criteria- Approach

- Start with basic buffer approach, include if 50% of parcel inside
 - Centres Royal Oak, Tillicum (400-m buffer, down from 500-m)
 - Villages Broadmead, Strawberry Vale (250-m)
 - Primary Corridors 200-m from road centre line (conceptual only)
- Refine based on natural breaks, e.g., major land use, highways, blocklines/streets, rural areas
- Adjust for overlap (Broadmead and Royal Oak)
- Apply a logic check does this make sense?

Discussion Questions

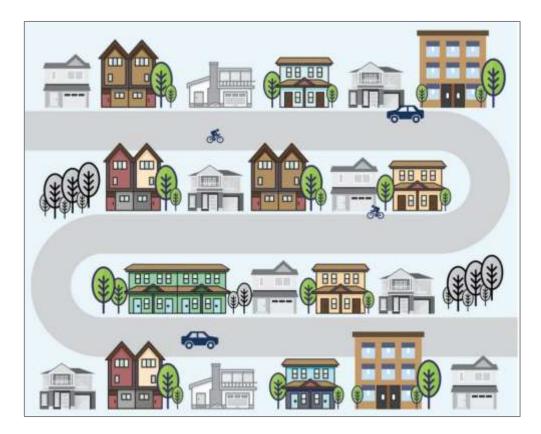
- 1. What do you like about the approach to Primary Growth Areas?
- 2. What concerns do you have about the Primary Growth Area approach?
 - a. General concerns?
 - b. Specific areas?
- 3. What initial thoughts to you have on the general approach for the parcel-based mapping of Centres and Villages?



Housing Diversity in Neighbourhoods

Discussion Topic #2

3. Expand Housing Diversity in Neighbourhoods



- Support a broader range of housing choices in Neighbourhoods through infill to better meet community needs
- Provide housing opportunities for all stages of life
- Include a mix of ground-oriented and low-rise houseplexes, apartments, and townhouses offering different tenure types and affordability levels

Housing Forms Examples



Small lot Single Detached



Garden Suites



Houseplexes









Low-Rise Apartments

Saanich

New Design Guidelines to Provide Guidance

Stacked Townhouses

Criteria – Suitability up to 3-storeys

Assess suitability of applications for increased residential density up to 3-storeys in Neighbourhoods:

- Proximity to transit, amenities, and Active Transportation infrastructure
- Size and orientation of parcel
- Ability to provide sustainable transportation options
- Maintain mature trees and provide adequate open space to enable livability and privacy
- Compatibility with existing neighbourhoods in terms of setbacks, massing, building materials, and access
- Mix of unit sizes and types
- Underground service capacity

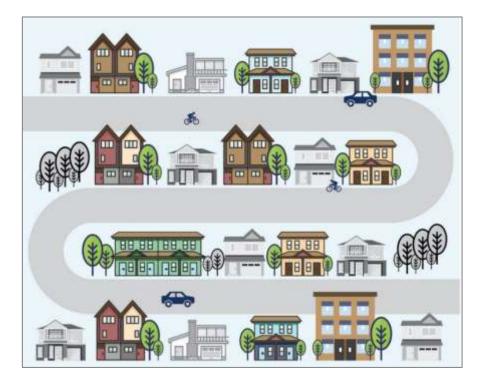


Criteria – Suitability up to 4-storeys

Consider 4-storey residential or mixed-use forms in *limited locations* in Neighbourhoods (in addition to 3-storey):

- Locational criteria (one of)
 - Major Road/Frequent Transit Route
 - Within 800-m of the core of a Centre/400-m of the core of a Village
 - Neighbourhood Hub or Secondary Corridor
- Site is large enough to accommodate the proposed use, as well as required access, open space/green infrastructure, parking and design guideline considerations
- Convenient access to a Major or Collector Road

Neighbourhood Homes Study



Starting soon!

- Terms of Reference going to Council (target June)
- Sign-up for project updates
- Housing Division | District of Saanich
- Project lead: Carley Friesen

Discussion Questions

- 1. What key questions or thoughts do you have about the proposed building forms?
- 2. In Neighbourhood areas, typically we would consider smaller-scale infill housing forms up to 3-storeys. With regards to Draft Plan criteria:
 - a) What do you like?
 - b) What is missing?
- 3. Consistent with the 2008 OCP, up to 4-storeys is considered in limited locations. Additional criteria for this housing form is included in the Draft Plan:
 - a) What do you like?
 - b) What is missing?





Relationship Between Plans

Discussion Topic # 3

Saaner



Relationship of Plans

Current OCP Bylaw includes:

- General Plan (also referred to as OCP)
- Centre, Corridor and Village Plans (Shelbourne valley Action Plan, Uptown Douglas Plan)
- Local Area Plans
- Development Permit Area Design Guidelines

Other Saanich and Regional plans also inform decision making



Relationship of Plans

- Intention is that plans work together as a whole to provide guidance for decision-making
- Currently limited policy to express plan hierarchy or resolve potential conflicts between plans



Why are we discussing this?

- Desire for improved clarity on how various plans inform decision-making
- Identified in earlier internal and external engagement
- Recommendation in Development Process Review (2021) to update key policies to provide greater clarity and address conflicting policy
- Direction from Council to include this item as part pf OCP review process





Context – Other jurisdictions

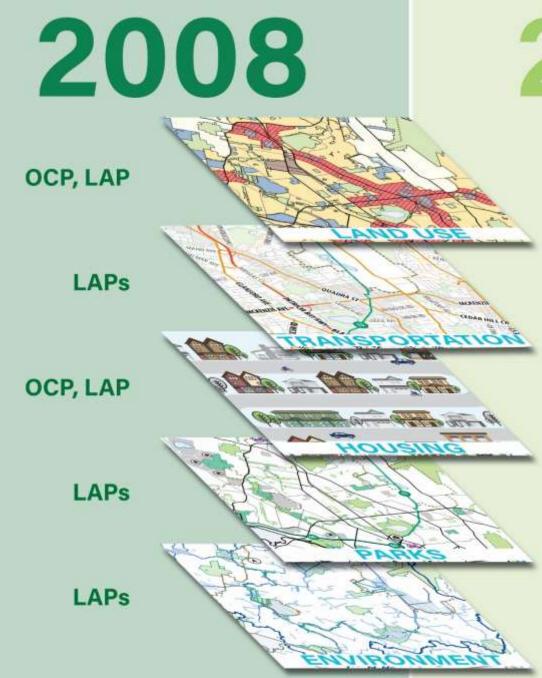
- Range of approaches to adopting area plans many communities adopt area plans by resolution
- Plans adopted by resolution are still valid policy documents, but don't have bylaw status
- Often amendments to OCP bylaw to include key directions of area plans that are adopted by resolution



Context – Planning Framework

- Fundamentally different planning context now vs. 2008
- Much more comprehensive suite of plans and strategies to deal with issues like transportation, parks, environment, housing, etc.
- Imperatives of climate change and housing necessitate a more responsive policy framework
- Council has directed staff to move from Local Area Planning to Centres, Corridors and Village Planning

Context



2023

OCP, CCV Plans, LAPs, Infill Policy and Regs.

Climate Plan, Active Transportation Plan, Road Safety Plan

OCP, Housing Strategy

Parks and Recreation Master Plan

Climate Plan, Biodiversity Conservation Strategy, Urban Forest Strategy



Key Concerns / Issues

- Concern about age of Local Area Plans and their ability to respond to changes / District-wide goals
- Are we getting desired outcomes?
- A desire to have greater clarity on how plans work together to guide decision-making
- How to deal with conflicts between newer more general policy and older more specific policy
- Concern about how LAPs will remain relevant as they become out of date more
- Desire to have area plans followed more closely, particularly those that were recently adopted




Question 1

1a. Are there any other key issues or concerns we should be aware of regarding the planning framework?


1b. What is the key content in older Local Area Plans?

Planning Framework



General Plan

(OCP)

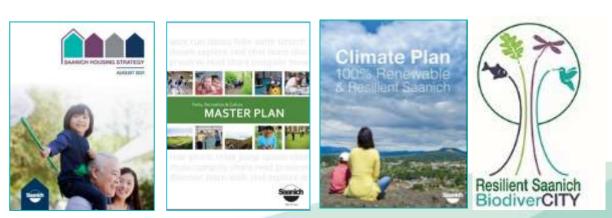


Centre Corridor and Village Plans

Post-2008 LAPs

Pre-2008 LAPs

Sanci









Potential Options

- 1. Equally prioritize OCP, CCV Plans and Local Area Plans in decision making
- 2. Prioritize the OCP in decision making
- 3. Prioritize OCP and recent area plans (post 2008) in decision making

1. Prioritize all plans equally






General Plan (OCP)

Centre Corridor and Village Plans

Post-2008 LAPs


Pre-2008 LAPs

2. Prioritize the General Plan (OCP)



General Plan

(OCP)




Centre Corridor and Village Plans

Post-2008 LAPs

Pre-2008 LAPs




3. Prioritize General Plan (OCP) and recently adopted Plans



General Plan

(OCP)



Centre Corridor and Village Plans

Post-2008 LAPs

Pre-2008 LAPs

293))(F



Question 2

2a. What are the pros and cons of each of the options?

2b. Do you have a preferred option?





Wrap-Up and Next Steps

Strategic OCP Update

Saaner



We Want Your Feedback!

- General public
 - Webinars/Q&A May 30, June 7
 - Open Houses June 6, June 17
 - Digital Workshops June 13, June 15
 - Survey launched! (Closes June 30)
- Targeted workshops
 - Saanich Community Association Workshop May 31
 - Housing Providers/Industry Workshop June 20
- Sign-up for a workshop/mark your calendar





Thank-you!

- Amber Walker
- Project Lead
- t. 250-475-5494 x3452
- e. amber.walker@saanich.ca

Saane

• web: <u>www.saanich.ca/ocp</u>